

I wonder if there is

JOHN MASON, 450 acres, Mar. 30, 1647. Upon the main head of the lower bay formerly granted to Wm. Mills 10 Feb.

Land grant 10 February 1643.

Location: Isle of Wight County

Description: 450 acres upo the main head of the Lower Bay Creek upon certain beaver dams.

begin x main head of the Lower Bay Creek

"upon certain Beaver dams"

begin at an oak on side of a Beaver Dam NNE 320p (for length)
WNW 425 (for breadth "to the aforementioned)

...450 acres being surveyed ...due to Nathaniel White Dec'd...?

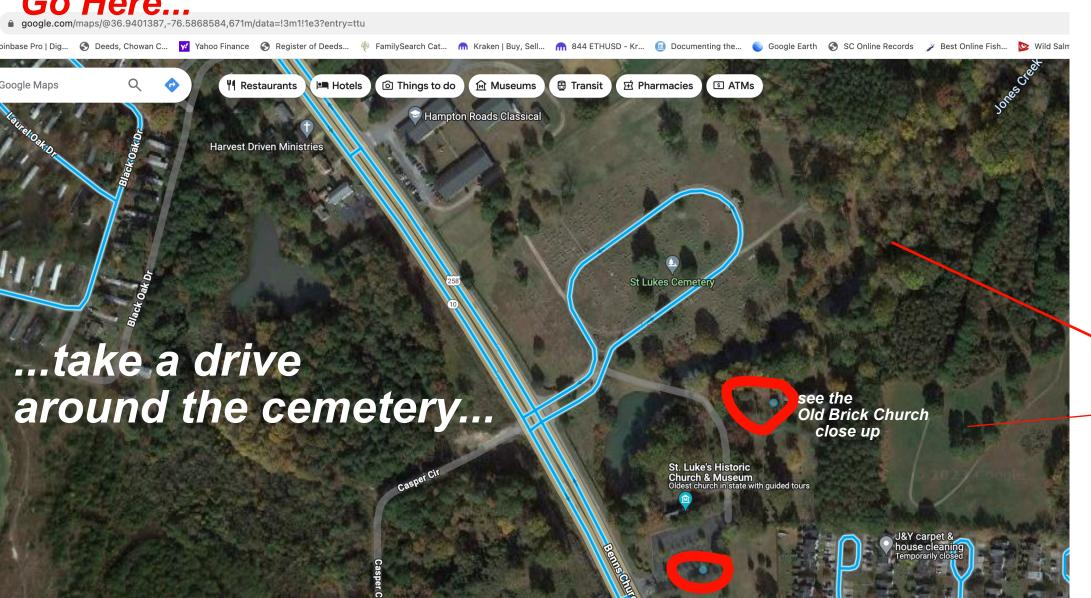
Mills, William. grantee.

Creation Date

1643 - 0210

Description

a better view...



This creek will

begin x mouth of Herring Branch (said branch runs into Mill Run) 'a little above the cart way leading over the run'

thence along the sd branch East'ly to the Road abutting to Capt James Benn thence along the said line to an oak near the road at the head of 'a' Reedy branch 'over' the sd road

(the sd Road running N'ly into a Creek)

Arrow Swamp and William Wheatly. Also, 60 acres in the derring Branch and Capt. James Benn.
Samuel Selden, Thomas Dixon and Henry Lightfoot.

10W DB 2, p 216

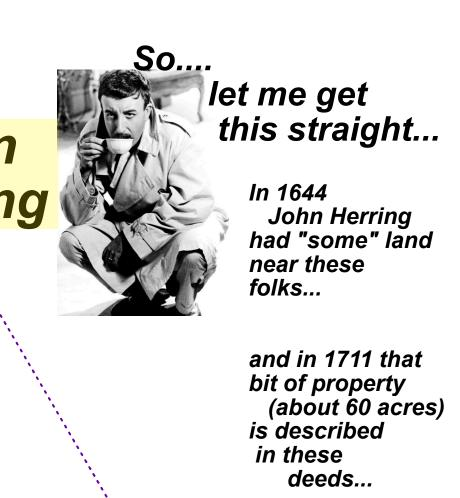
& from the mouth of the last mentioned branch... up the Creek and Run over the Cartway to the mouth of Herring branch aforesd

Herrings Plantation bounded as followeth:

begin x mouth of Herring Branch
...said branch runs into the Mill Run
(a little above the Cartway over the Run)
E'ly to the head thereof... abutting to Capt James Benn

...thence a line to head of a Reedy branch over the road running N'ly into a Creek

...and from the mouth of the last mentioned branch "up the Creek & Run over the Cart way to the mouth of Herrings branch"



his ostato in too who dyes of they same to alite his texto who will be mond by cuty Consor

Mr Robert Coleman

Robert Dunston (minister before Bracewell))

and sidely out informed in I gomes of my or and the or those the

https://www.jstor.org/stable/4244334 [3]

On the 13th day of 7ber 1644, Capt. John Upton and Margaret his wife conveyed unto John Mason land which was patented by said Upton adjoining William Wright, John Leveridge and (Vol. 1, page 420, Isle of Wight County).

William

Wright

Wright


A 1679 purchase that I have not verified...

Seventeenth Century Isle of Wight Will and Deed Book I by Boddie The chain of title on this parcel held by John Mason is given in 1679. ...Whereas Col. John Upton

with consent of wife Margaret by deed 13 Aug. 1647, did sell to John Mason a certain parcel of land they sold to Thomas Edson and now George Edson, son of Thomas, sells to Robert Coleman. 9 Nov. 1679.

2230 acres at Corrawaugh in Isle of Wight County (being part of the tract of 7800 acres granted to Robert Pitt, Joseph Bridger, decd., and William Birk (Burk), Gent. on 7 Jun-1666) and bounded by Corowaugh Swamp; Bow Also, 60 acres in the lower parish called "Herring Plantation" and bounded

Herring Plantation



Walter Rutter and Martha Bagnall's daughter, Martha Rutter, married John Long, the son of Daniel James Benn this guy seems to be related to this guy

...this William Wright has been around since 1644

